#### **GEOGRAPHY**

Paper 2 Advanced Physical Options INSERT

9696/22 May/June 2013

1 hour 30 minutes

#### READ THESE INSTRUCTIONS FIRST

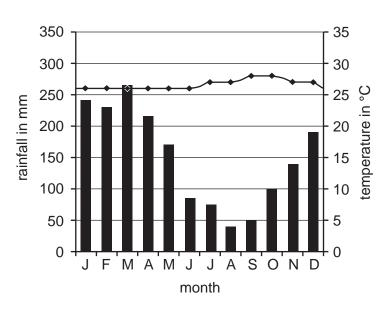
The Insert contains all the Figures and the Photographs referred to in the questions.

This document consists of 5 printed pages and 3 blank pages.



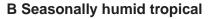
#### Fig. 1 for Question 2

#### Climate graphs for humid and seasonally humid tropical areas

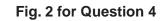


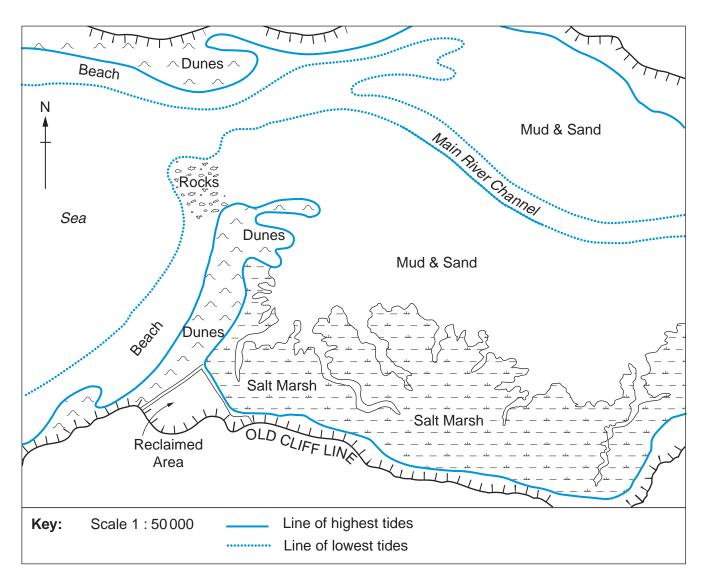
#### A Humid tropical

Annual climate Manaus, Brazil (latitude 3°S)



Annual climate Kano, Nigeria (latitude 12°N) 350 35 300 30 ပ္ 25 250 rainfall in mm temperature in 200 20 150 15 100 10 50 5 0 0 JFMAMJ JASOND month

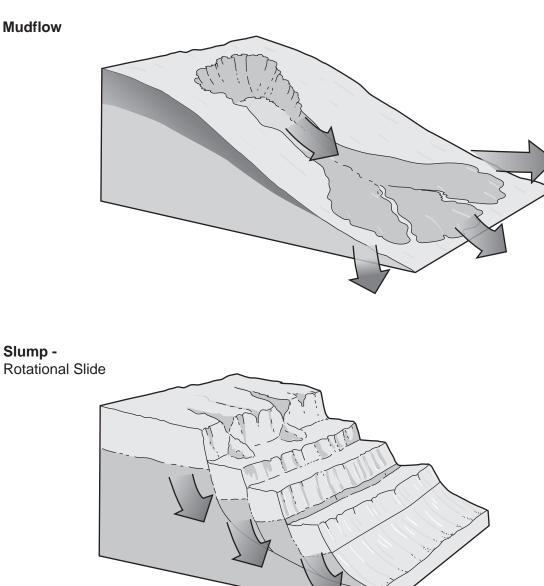




An area of tidal sedimentation and coastal salt marsh

## Fig. 3 for Question 5

Two types of mass movement affecting slopes



## Photographs A and B for Question 8

#### Desert landforms

## Photograph A



## Photograph B



9696/22/INSERT/M/J/13

# 6 BLANK PAGE

#### © UCLES 2013

#### 7

### **BLANK PAGE**

# 8

#### **BLANK PAGE**

Permission to reproduce items where third-party owned material protected by copyright is included has been sought and cleared where possible. Every reasonable effort has been made by the publisher (UCLES) to trace copyright holders, but if any items requiring clearance have unwittingly been included, the publisher will be pleased to make amends at the earliest possible opportunity.

University of Cambridge International Examinations is part of the Cambridge Assessment Group. Cambridge Assessment is the brand name of University of Cambridge Local Examinations Syndicate (UCLES), which is itself a department of he University of Cambridge.